OUR SERVICES





TAS

VIC

WA

OLD

At AMETS Tenements & Geoservices, we free you up to focus on your projects.

SA

Our services are flexible, and can be tailored to your suit your project needs or business requirements.

As the trusted leaders in mining compliance, you can be sure that your project is in safe hands.

Contact us to find out more about how we can support you or your business, and to obtain an obligation free quote.

TRUSTED LEADERS IN MINING COMPLIANCE



NSW

NT

PO BOX 1593, TAMWORTH NSW 2340

INFO@AMETS.COM.AU

ABN 30 140 504 098

PNG

AUSTRALIAN MINING & EXPLORATION TITLE SERVICES PTY LTD

OUR SERVICES INCLUDE

MI =

TENEMENTS & GEOSERVICES

TENEMENTS GEOSERVICES Technical Due **Historical Data** Tenement Reporting Diligence Reviews Management Monitoring & Native Title & GIS Data Room Acquisition **Cultural Heritage** Mapping Management Land Access & Admin Project Stakeholder Support Approvals Marketing Engagement Services Safety / Risk Stakeholder Data Tenure Management Agreement Management **Reviews** Systems Management

TENEMENTS

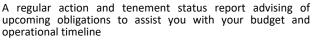
😰 TENEMENT MANAGEMENT

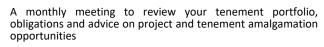
Our Tenement Management Package includes:



our secure proprietary database

Hosting and maintenance of your tenement particulars within



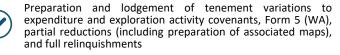




Updated tenement register provision on request




Rates, fees and notices for government and environmental bodies





Management of Environmental Authority, Health and Safety and Royalty Returns



Advice and interpretation on mining, extractive and exploration legislation

Priority notifications on AMETS news and updates which may include industry relevant updates, changes to state legislation, funding initiatives that AMETS has the advantage of knowing through our extensive industry connections

TENEMENTS (CONT.)



TENEMENT MANAGEMENT

Additional Tenement Management Services include:

Advertising

NSW and VIC have specific requirements and processes for advertising new applications in both state and local newspapers.

Applications

Preparation of applications which can include drafting maps, work programs, environmental and community consultation programs, lodging all documentation and liaising with government departments.



Dealings (including joint ventures)

AMETS can take care of all matters relating to dealings, including but not limited to caveats, the registration of joint venture agreements and the registration of agreements.



Objections

Dealing with objections to applications received from landowners or the public.



Planning Permits

Preparation, lodging and amendments to planning permits.



Renewals

Includes preparation and lodgement of renewal applications with the assistance of supporting documentation from the client.



Transfers

AMETS can liaise with all parties and Government departments to ensure the transfer processes smoothly until completion.

MONITORING & ACQUISITION

Moratorium Mapping

Weekly, fortnightly and monthly maps of available or soon-to-be available ground in each state and territory.

Monitoring Mapping

Our team of Geologists can produce highly detailed and specific maps allowing you to monitor ground you are interested in.



LAND ACCESS & STAKEHOLDER ENGAGEMENT

Our team can save you time and money by assisting you to effectively engage with landowners and the broader community, ensuring that your project has the best chance of succeeding. Our best practice, value for money Land Access and Community Engagement solutions are tailored to suit your project needs and internal requirements.



SAFETY & RISK MANAGEMENT SYSTEMS

AMETS Safety & Risk Management Systems are designed to help you proactively identify, assess and mitigate potential hazards and risks in your operations. Our experienced team can provide you with the framework to conduct thorough risk assessments, develop customised safety plans and provide ongoing support to address emerging risks. Our systems can minimise the likelihood of costly incidents and disruptions, and ultimately contribute to a more secure and efficient work environment.

AMETS.COM.AU

TENEMENTS (CONT.)

DUE DILIGENCE

AMETS can provide a range of Due Diligence Reports from simple status reports of tenements to more complex reports required for acquisitions and Prospectus'. Our more complex reports identify current and future liabilities, native title affected land, landowner agreements, planned and overlapping renewables projects and possible long-term issues. AMETS Due Diligence Reports are an indispensable tool to assist with strategic decision making and to mitigate risk and potential liabilities.

NATIVE TITLE & CULTURAL HERITAGE

Our experienced team can help you stay up to date with your native title and cultural heritage obligations, Australia wide. All matters relating to native title, including compensation, department correspondence and liaising with affected parties. AMETS can assist you to navigate the ever-changing obligations and reduce your risk of non-compliance.



ADMIN SUPPORT SERVICES

Our Admin Support Services provide comprehensive administration assistance to streamline your business operations, ensuring efficiency and allowing you to focus on your core activities. Services include assistance with grant or funding applications, drafting of department required documentation, data entry and data management. Our Admin Support Services are flexible and can be tailored to suit your requirements.



STAKEHOLDER AGREEMENT MANAGEMENT

AMETS offers a range of solutions to manage your obligations under a range of Stakeholder Agreements. These may include assisting you to managing landholder agreements, agreements relating to overlapping tenure and shadow management of agreements. We can assist with Compliance Monitoring (ensuring parties adhered to the terms of the agreement), Performance Tracking (monitoring the progress of agreements to ensure milestones are met) and Communication Management (keeping stakeholders informed and engaged through regular updates and meetings).

GEOSERVICES



TECHNICAL REPORTING

Technical Reporting

AMETS assists with preparing and lodging annual statutory reports, ensuring compliance with state-specific guidelines. We provide clients with regular schedules for report due dates and notify them of any changes to prescribed guidelines across all Australian states.

Rehabilitation Reports

Our services include the preparation and lodgement of necessary documentation related to the rehabilitation of ground disturbances. We ensure that all activities comply with environmental regulations, promoting sustainable practices across various jurisdictions.

Regional Project Assessment

We offer comprehensive assessments of open file data, tenement status, regional development plans, and cultural, social, and environmental constraints. These reports are tailored to client-nominated areas, providing valuable insights for strategic planning and decision-making.

Compliance and Advisory

We ensure adherence to tenure obligations, including applications, renewals, and surrenders, across all states. Our expert advisory services help clients navigate legislative requirements, ensuring efficient and compliant tenement management.

AMETS.COM.AU

GEOSERVICES (CONT.)

GIS MAPPING

GIS Mapping and Visualisation

AMETS offers comprehensive GIS Mapping services that enable clients to visualise spatial data effectively. Our dynamic maps integrate tenements, work programs, planned or overlapping renewables projects, and regional features, providing crucial insights for informed decision-making and optimised resource management.

Data Integration & Analysis

We specialise in gathering and integrating both spatial and non-spatial information into our GIS platform. This enables our team to perform comprehensive and meaningful detailed geospatial analysis, producing visual representations such as cross-sections and heat maps that reveal patterns and trends essential for strategic planning.

Compliance and Risk Management

Our GIS mapping services ensures and enhances compliance with land regulations, identifying critical information related to native title, environmental restrictions and planned or overlapping renewables projects. This proactive approach helps mitigate risks, preventing costly legal penalties and project delays.

Strategic Opportunity Identification

Through GIS mapping, we uncover valuable insights about neighbouring properties and infrastructure. This information aids clients in identifying strategic opportunities for expansion, collaboration, and effective project execution, enhancing overall competitiveness in the market.



APPROVALS (APO, WORK PLANS, ENVIRONMENTAL (MINING) LICENCES, PEPR, ETC.)

Works Approvals

This includes the preparation and lodgement of all documents relating to approvals for mining and exploration work, including drilling activity.

Work Plans, Code of Practice & Low Impact Exploration

Our team develops comprehensive Work Plans for exploration, small scale mining, and extractive activities, including quality maps, community engagement plans and rehabilitation plans. We also prepare exploration proposals assessed against the Low Impact Exploration criteria and submit notifications to relevant parties. AMETS also facilitate the Code of Practice process for Low-Risk Mines or Small Quarries, including planning permits.

Assessable Prospecting Operation (APO)

We assist in preparing and submitting APO applications for exploration activities, including those that do not comply with CEA criteria, ensuring all required details and supplementary forms (REF, AIS etc.) are submitted.



DATA MANAGEMENT

Data Compliance

We understand the importance of regulatory compliance. Our data management solutions are designed to meet industry standards and legal requirements, safeguarding our clients' data integrity and security.

Data Cleaning & Quality Assurance

We provide comprehensive data cleaning services to eliminate inaccuracies and inconsistencies. Our quality assurance processes ensure that our clients' datasets are complete, accurate, and ready for analysis.

Environmental (Mining) Licence

We create and update Environmental (Mining) Licence applications (formerly Mining Management Plans - MMP), outlining operational conduct, environmental impact management, and safety measures. Our comprehensive approach ensures compliance with current regulatory requirements, community expectations, and the new environmental protection framework in the Northern Territory. We also assist with updating existing MMP approvals to Environmental (Mining) Licences.

Program for Environment Protection and Rehabilitation (PEPR)

For South Australian operations, we prepare detailed PEPRs for 12-month and ongoing approval which describe mining operations, environmental protection strategies, and rehabilitation plans in accordance with state-specific requirements.

Geospatial Data Management

Specialised in managing spatial datasets, we offer services in data conversion, georeferencing, and spatial analysis to support geological and tenement management needs.

ETL Processes

Our team excels in using extract, transform, and load (ETL) processes that ensure seamless data integration from diverse sources. We use advanced tools and technologies to extract, transform, and load data efficiently, ensuring that our clients have access to accurate and timely information.

GEOSERVICES (CONT.)



HISTORICAL DATA REVIEWS

Historical Data Extraction

Skilled in extracting data from legacy systems and historical records, preserving valuable information for analysis and compliance.

Data Transformation & Integration

Expertise in transforming historical data to align with current operational needs, integrating seamlessly with modern data management systems.

Compliance & Validation

Ensuring all historical data reviews meet legislative and regulatory requirements, providing clients with confidence in their data management practices.



DATA ROOM MANAGEMENT

Secure Data Management

Advanced security features to protect sensitive data, ensuring compliance with industry standards and regulations.

Efficient Organisation

Structured data management that facilitates easy access and retrieval of documents, enhancing operational efficiency.



PROJECT MARKETING

Development of Marketing Collateral

AMETS can assist with the development and promotion of advertisements and marketing materials for Australian and International Projects. Whether you are looking to sell a project, buy an asset or seek joint venture partners, we can assist with imagery, 2D maps, data and text for static and video advertisements, corporate investor or technical presentations, and share market announcements.



TENURE REVIEWS

Environmental and Planning Review

Our expert team conducts thorough assessments of environmental and planning sensitivities, identifying key factors such as strategic agricultural land, biodiversity areas, and relevant planning restrictions. This proactive approach ensures compliance and mitigates potential risks during exploration activities.

Land Tenure Evaluation

We specialise in evaluating land tenure, identifying Freehold, Crown, and Government-owned parcels. Our services include assessing overlapping and planned renewables projects, facilitating Land Access Arrangements and title searches, to ensure that clients have the necessary permissions and information to proceed with exploration confidently.



Data Cleaning and Quality Assurance

Comprehensive cleaning and validation processes to rectify inaccuracies and ensure the reliability of historical datasets.



Historical Map Georeferencing

Georeference maps from historical reports for integration into exploration interpretations.



Compliance and Transparency

Ensuring all data room activities meet regulatory requirements, fostering trust and accountability.

Collaboration and Communication

Tools and features that support seamless collaboration and communication among stakeholders.



Advertise and Market your Project to our Audience

Market and advertise your Projects digitally through our website, media channels and to our client base. Leverage off AMETS' broad national and international industry wide connections and enhance your campaign's potential for success.



Native Title and Cultural Heritage

AMETS is committed to upholding Indigenous rights by conducting detailed native title and cultural heritage reviews. We identify local Aboriginal Land Councils and cultural heritage sites, providing clients with essential guidance to navigate regulatory requirements and foster respectful engagement with Indigenous communities.

Reserve and Forest Assessment

Our tenure review includes a comprehensive assessment of protected areas, such as Nature Reserves and State Forests. We assist clients in obtaining access permits and navigating the necessary protocols, ensuring smooth exploration operations while adhering to environmental regulations.

